





LANDSCAPE STREET BUFFER












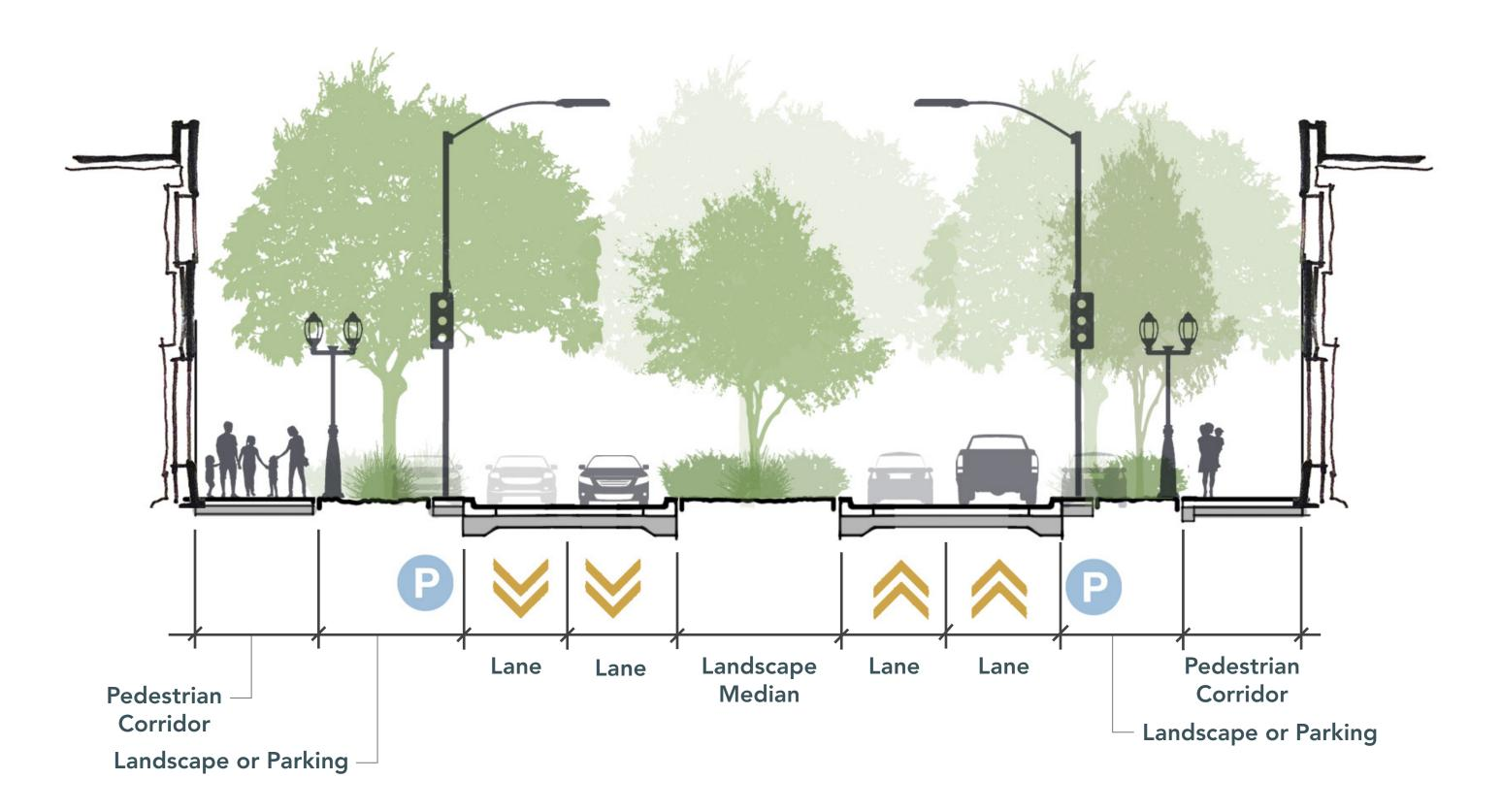
FOR ART INSTALLATION OR MONUMENTATION



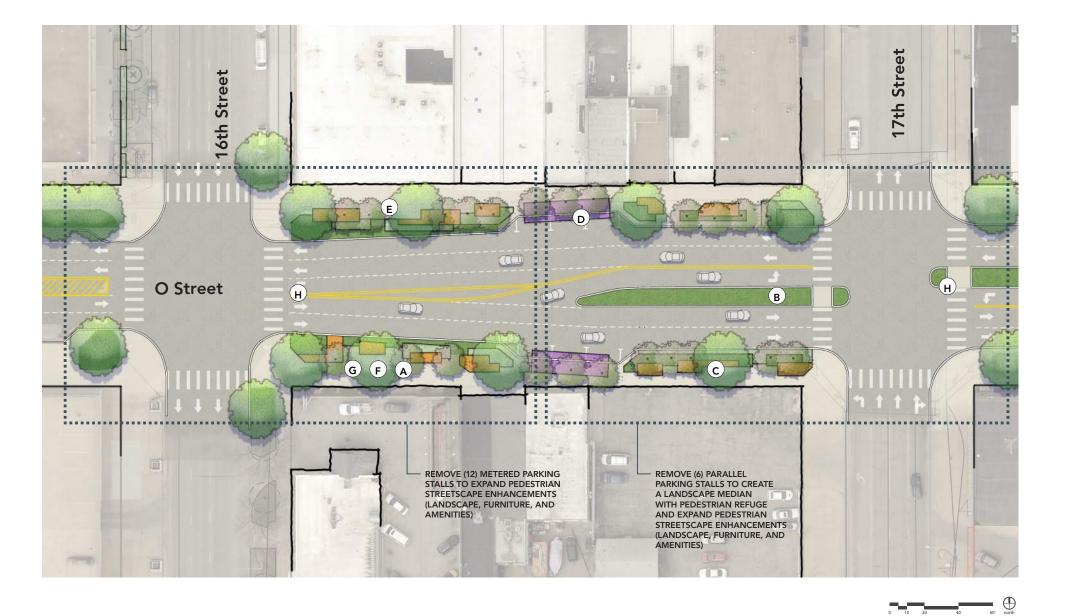




O STREET BETWEEN 22ND TO 25TH ST.









STREET LIVING ROOM



STREET TREE CANOPY AND LANDSCAPE













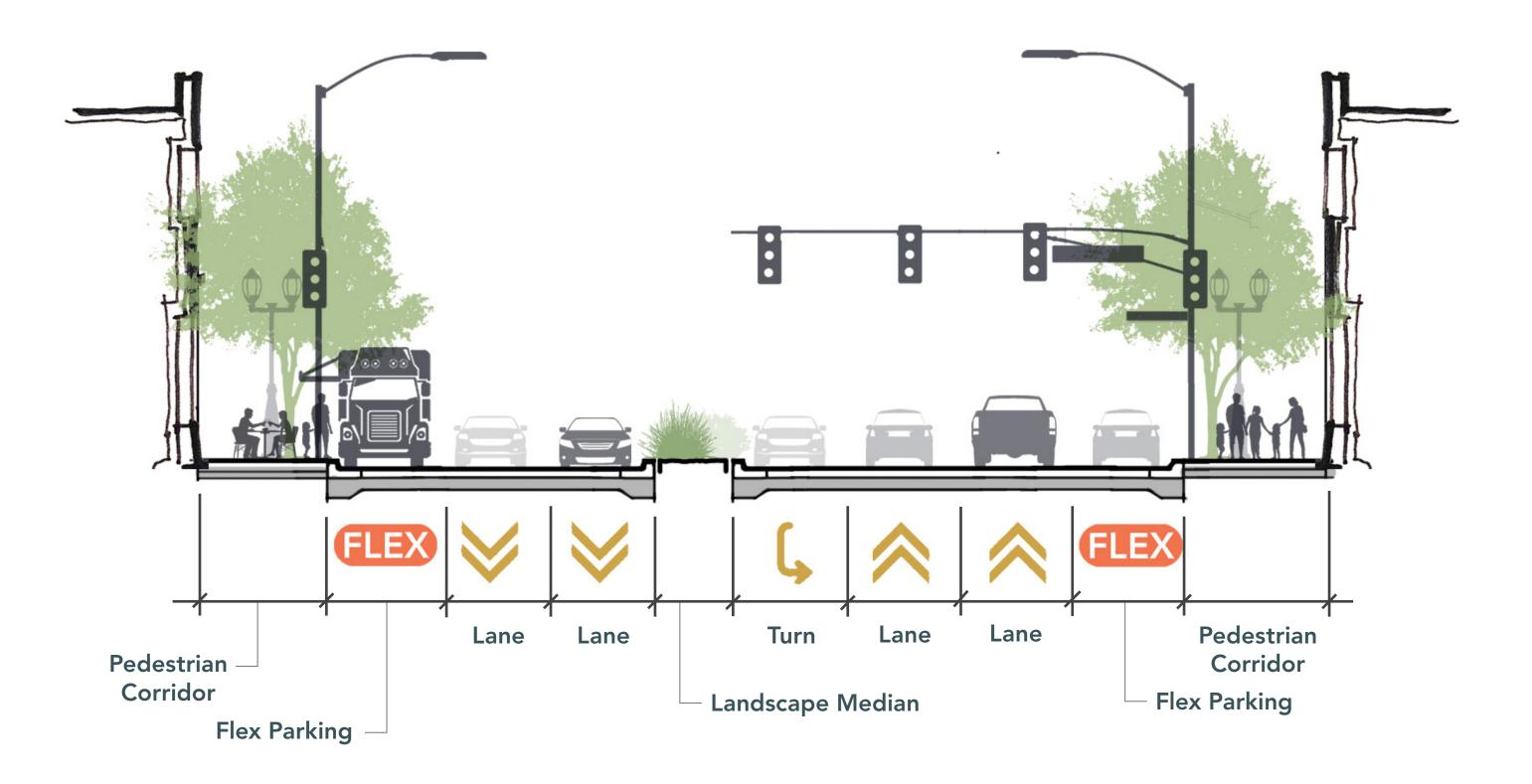




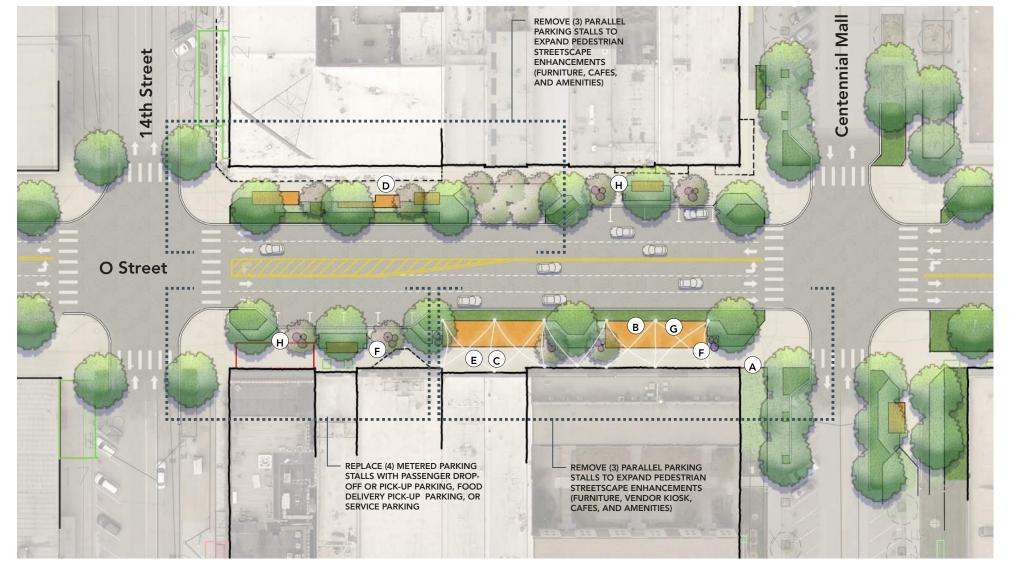


PEDESTRIAN REFUGE AT LANDSCAPE MEDIANS

O STREET BETWEEN 16TH AND 17TH ST.







60' north 0 10 20



LIGHTING FEATURES









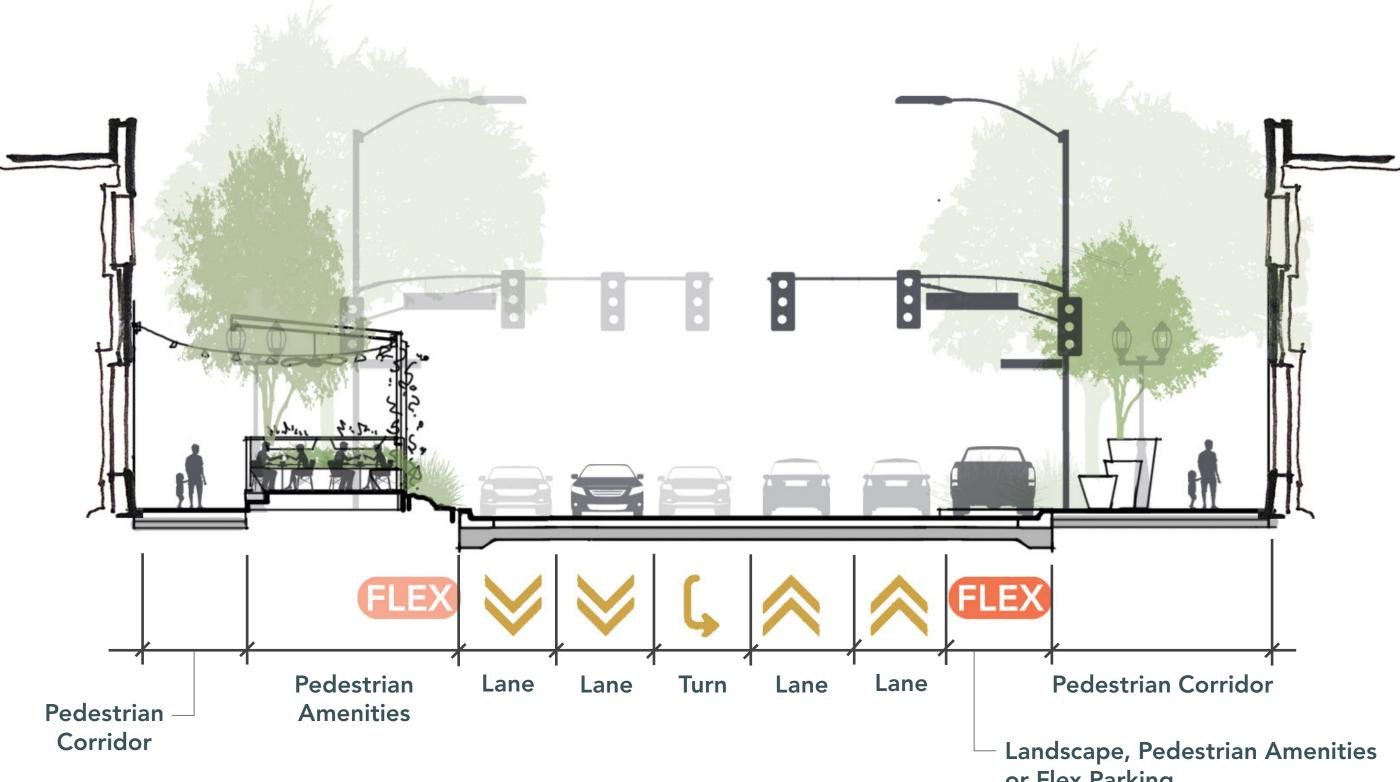






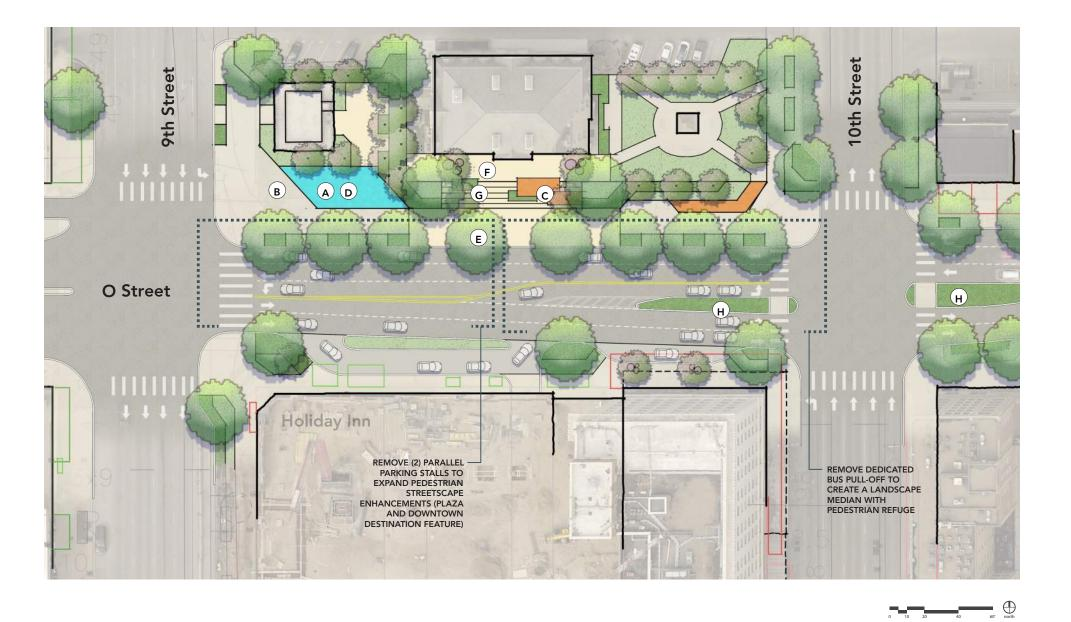


O STREET BETWEEN 14TH AND CENTENNIAL MALL



or Flex Parking

O STREET BETWEEN 9TH AND 10TH STREET







E TREE GROOVE PLAZA





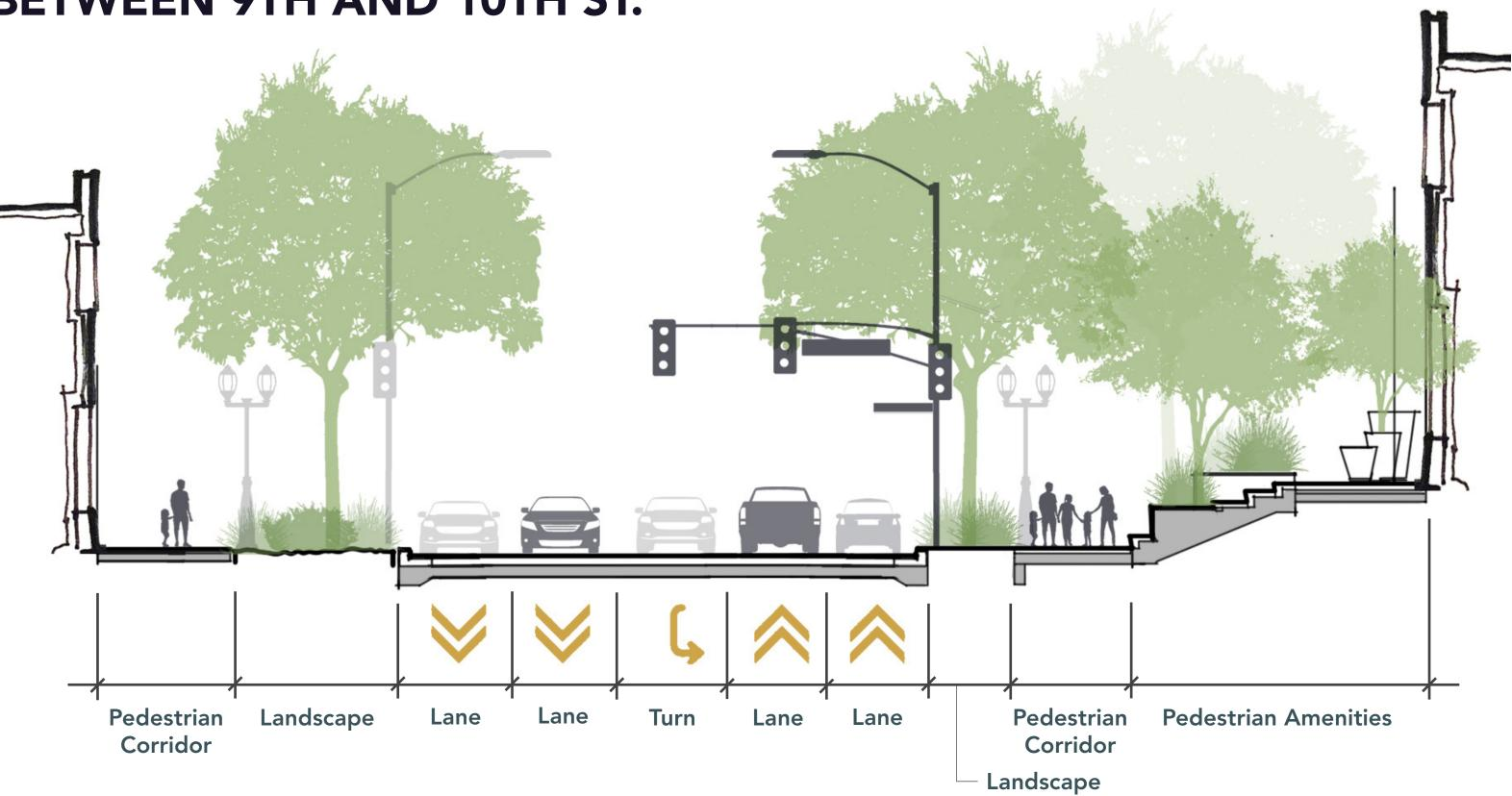


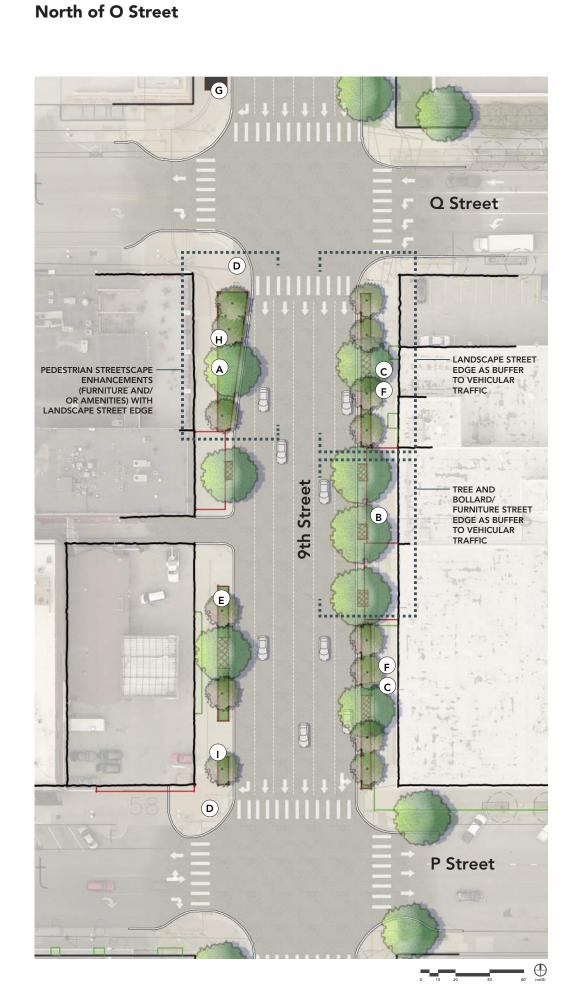






O STREET BETWEEN 9TH AND 10TH ST.









LANDSCAPE STREET EDGE

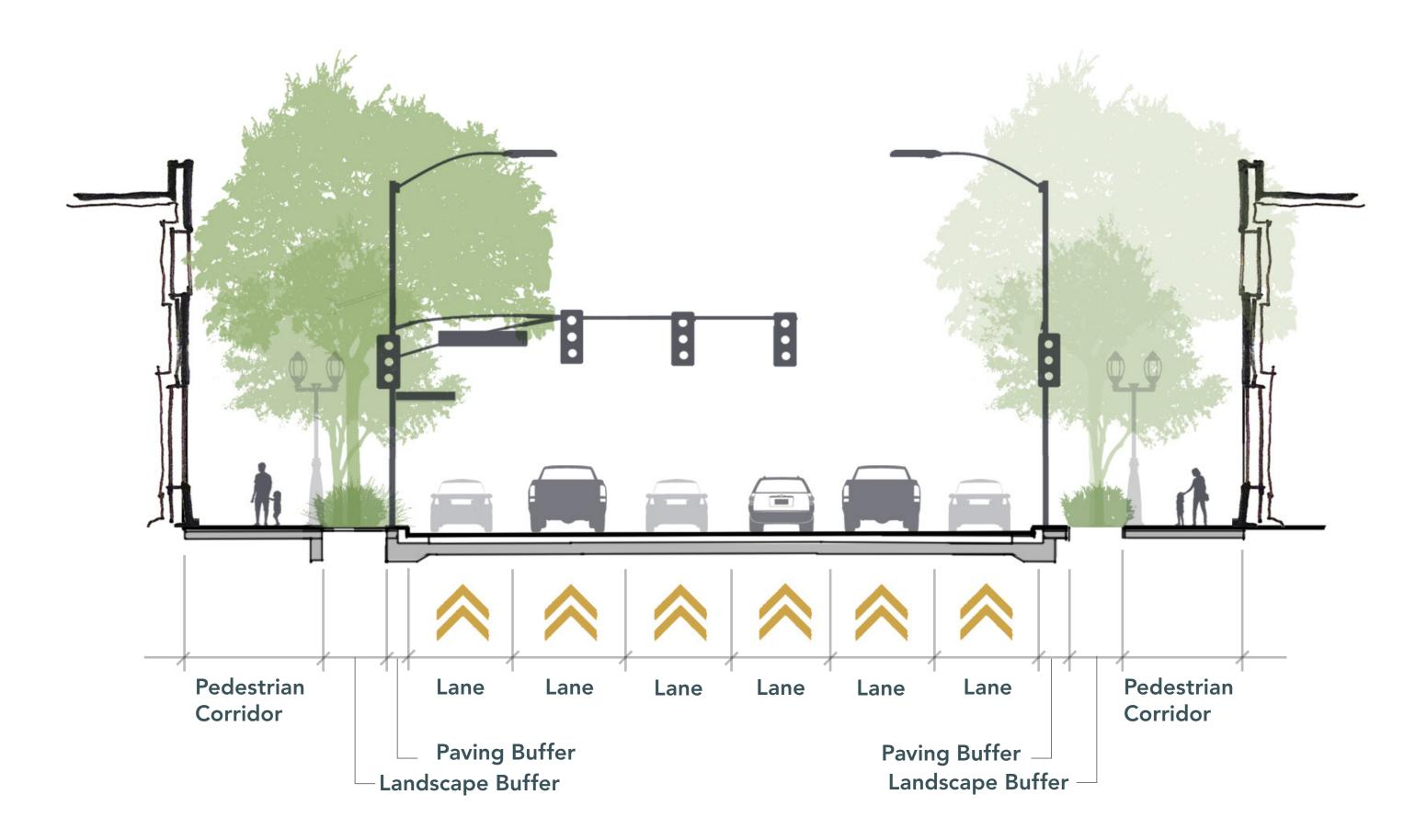
EMPHASIZED PEDESTRIAN NODES

TRANSIT CANOPY

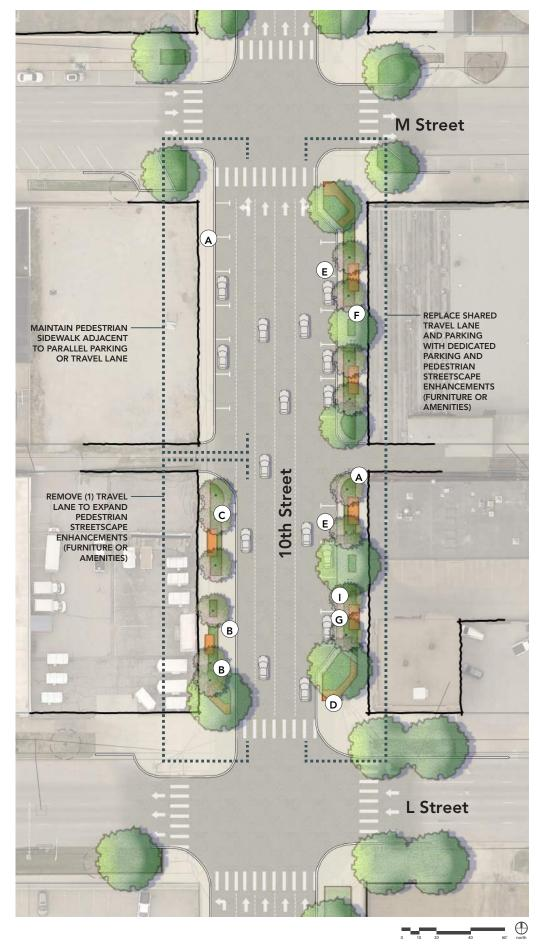








10th STREET South of O Street





BOLLARD STREET EDGE

NEIGHBORHOOD MARKERS

GATHER NODE



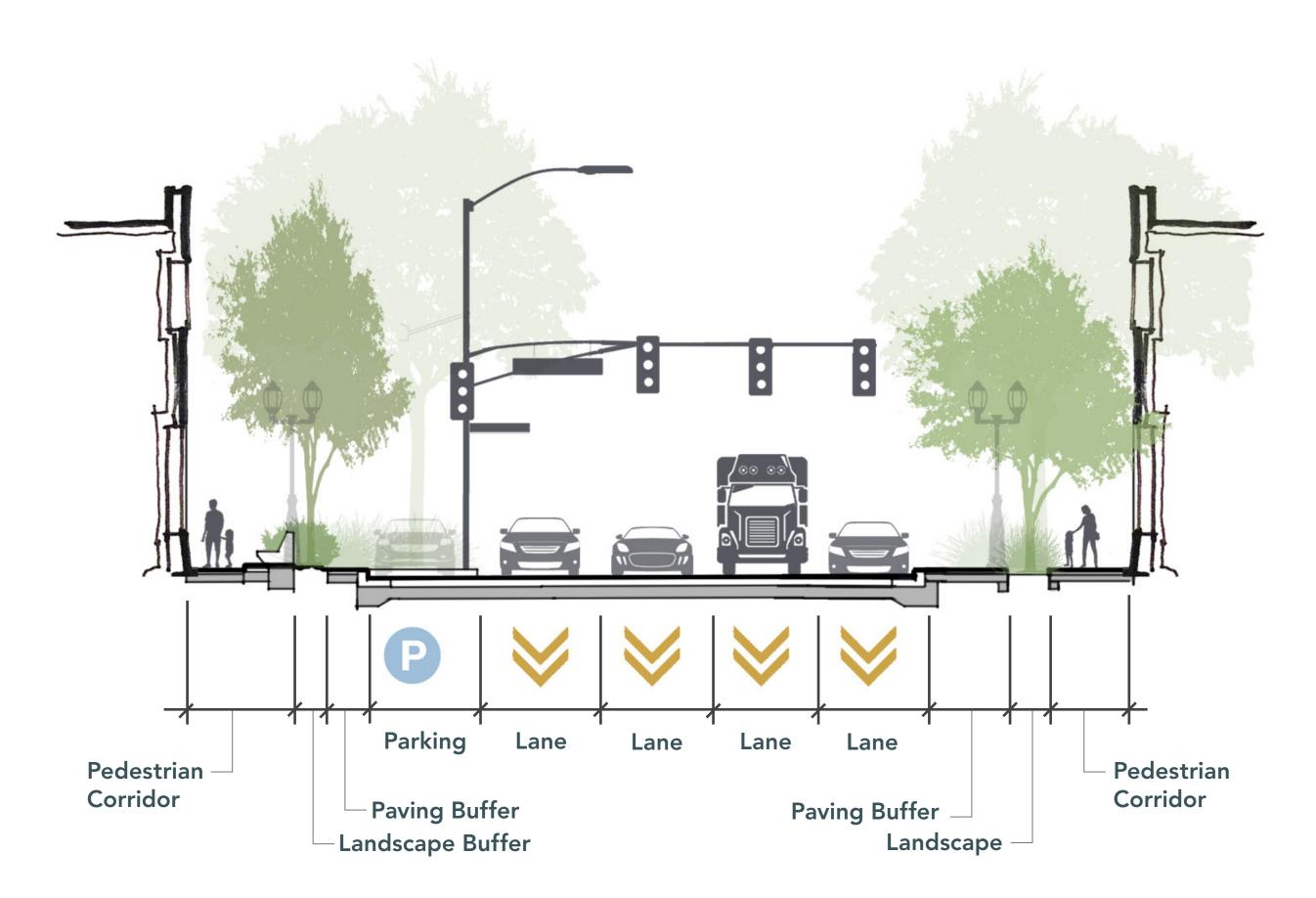




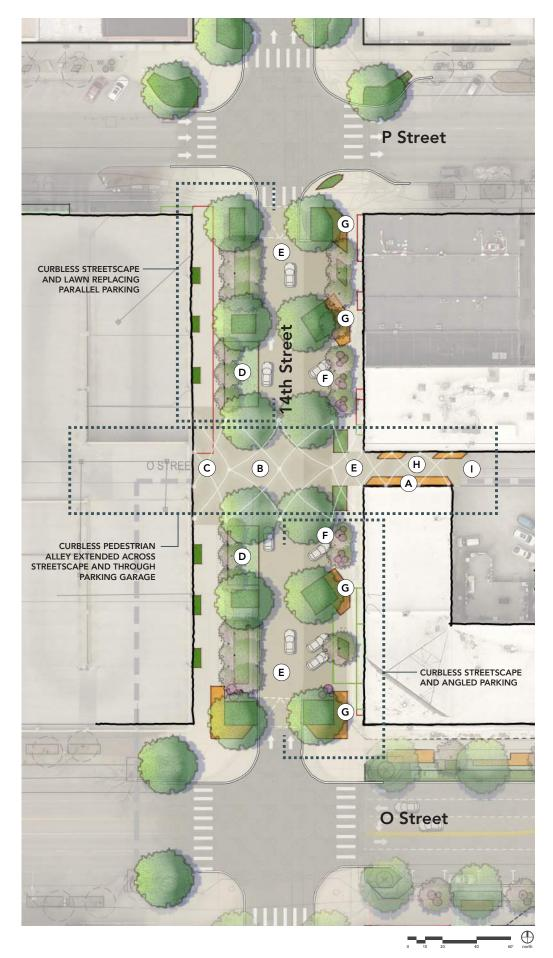
RESIDENTIAL CONNECTIVITY



STREET CAFE



14TH STREET BETWEEN O AND P STREET








MURALS

FLEXIBLE LAWN LANDSCAPE

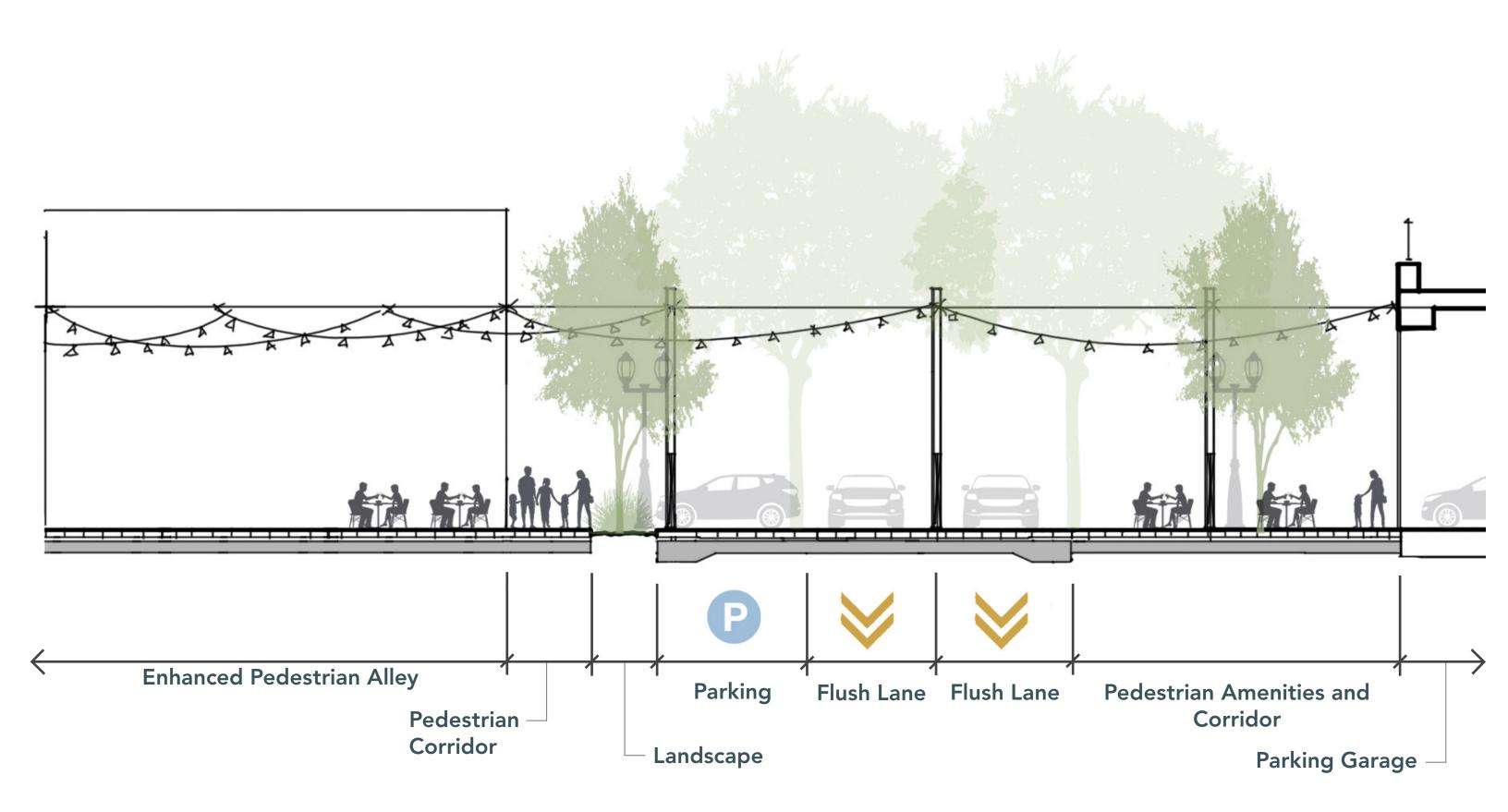




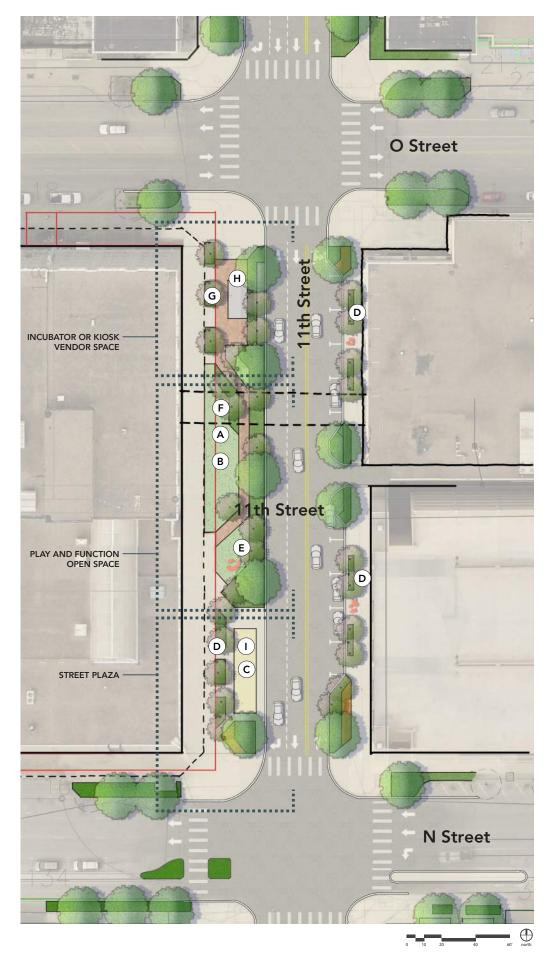


INTERACTIVE LIGHTING





11TH STREET BETWEEN O AND N STREET









UNIQUE SITE FIXTURES AND FURNITURE

PEDESTRIAN GREENWAY CORRIDOR

EXPANDED CAFES







PLAY FEATURES



11th STREET BETWEEN O ST. AND N ST.

